How to Tell if Austin Energy is Your Electric Service Provider

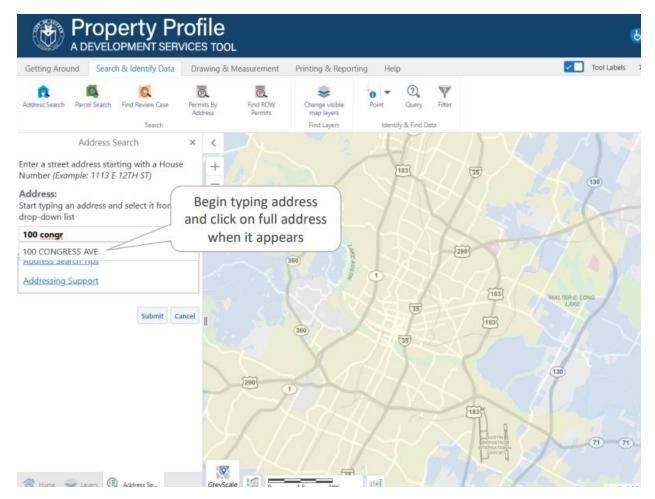
Step 1

Visit the City of Austin Property Profile tool at

https://maps.austintexas.gov/GIS/PropertyProfile/

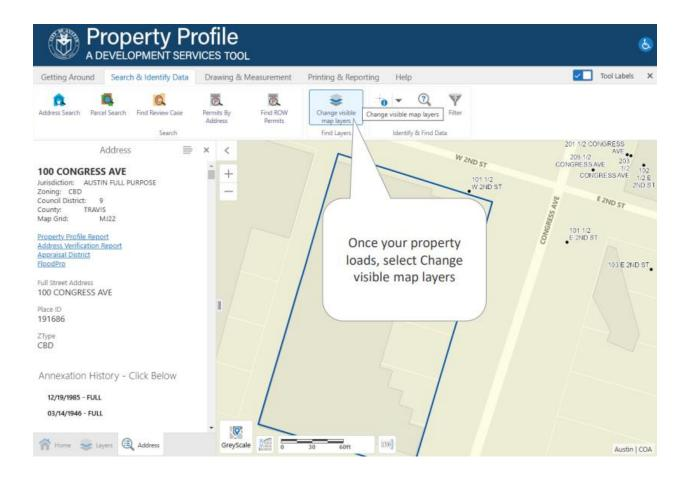
Step 2

Select "Address Search" at upper left and begin typing your address in the Address field; click on your address from the list when it appears. (Address must auto-complete in order to work.)



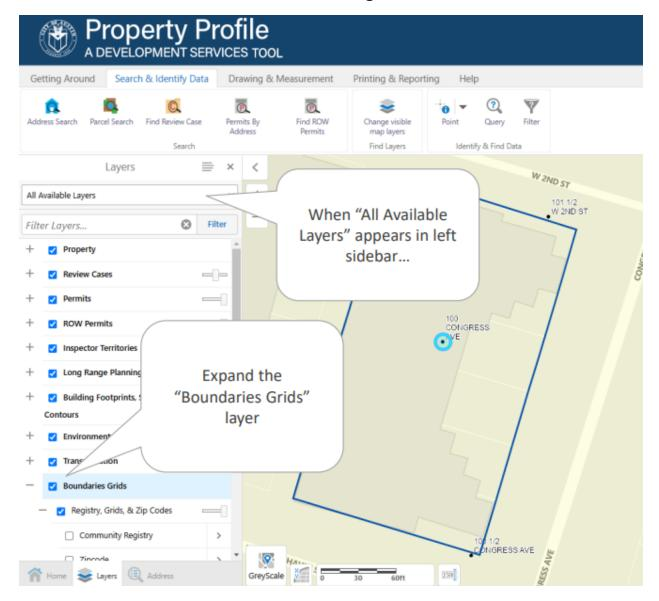
Step 3

Once your property loads, select "Change visible map layers" in the top ribbon.



Step 4

Selecting "Change visible map layers" in the previous step will display new information in the left sidebar. Click the + sign next to "Boundaries Grids."



Step 5

Under the heading "Boundaries Grids," select the box for "Austin Energy Utility Service Area." If the map for your address has the crosshatch pattern you see below, then Austin Energy is your service provider.

